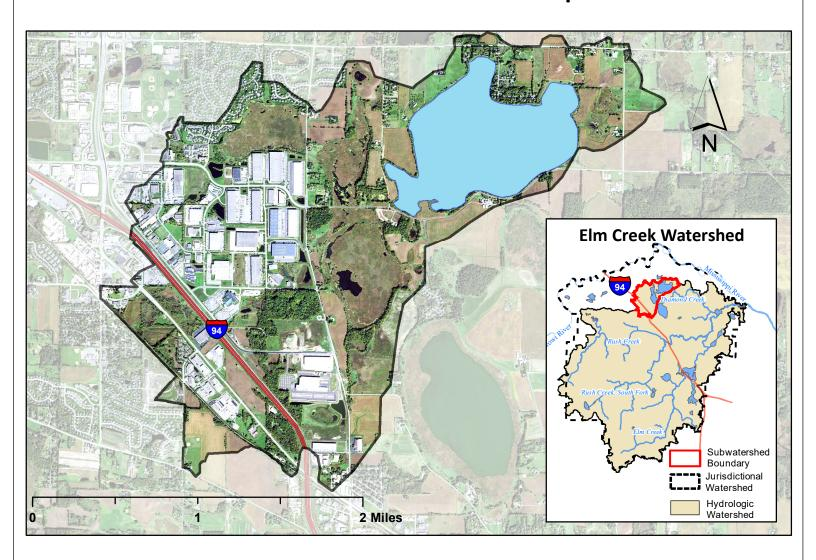
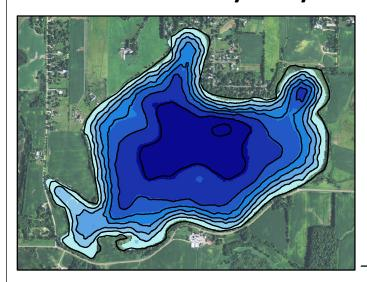
Diamond Lake Watershed Map



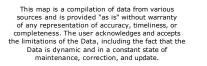
Diamond Lake Bathymetry



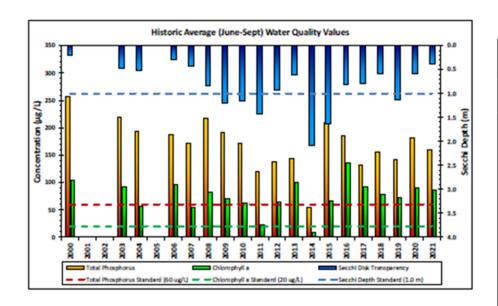
Lake and Watershed Characteristics

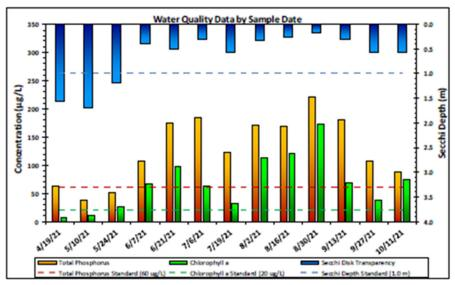
DNR#	27012500
Watershed Area	2,367 Acres
Lake Area	382 Acres
Percent Littoral Area	100%
Average Depth	3.97 ft.
Maximum Depth	7.37 ft.
Watershed:Lake Ratio	6.2:1
Impairment	Excess Nutrients in 2006
Classification	Shallow Lake

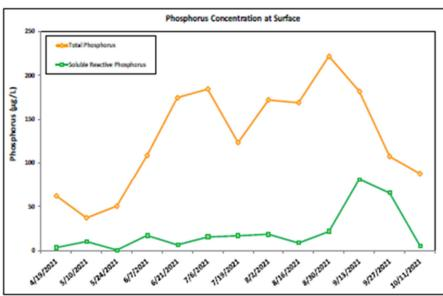
Water Resource Department Map Created: 11/24/2017 Revised Date: 12/4/2017











Diamond Lake Water Quality Report Card				
Year	TP	Chl-a	Secchi	Avg Grade
1998	D	D	F	D-
1999				
2000	F	F	F	F
2001				
2002				
2003	F	F	F	F
2004	F	D	F	F
2005				
2006	F	F	F	F
2007	F	D	F	F
2008	F	F	D	F
2009	F	D	С	D
2010	F	D	D	D-
2011	D	С	С	C-
2012	D	D	D	D
2013	D	F	F	F
2014	С	Α	С	B-
2015	F	D	С	D
2016	F	F	D	F
2017	D	F	D	D-
2018	F	F	F	F
2019	D	D	D	D
2020	F	F	F	F
2021	F	F	F	F
MPCA Standard	С	С	D	C-

Met Council Grading System for Lake Water Quality



Division of Water Resources November 2021